

Post-Draft Plan Update

Outreach Summary

200	✓Subway stations with digital screens ran digital messages systemwide at time of posting
50	✓ Social media posts promoting the Bronx Bus Network Redesign
13	✓On-street engagement events in the Bronx and Upper Manhattan in July and August
11	✓ Community Board presentations in the Bronx and Manhattan
9	✓Open Houses in the Bronx (8) and Upper Manhattan (1)
6	✓Workshops to introduce the project
3	✓Videos of our presentations to the Joint Borough Service Cabinet/Borough Board available on Bronxnet.org
2	✓ Fast Forward Community Conversations
1	✓Update to the public timeline with explanation to support transparency
✓	✓Met with all stakeholders who requested a meeting or phone call

Outreach Summary

16,000 ✓ Pamphlets handed out by our street team or distributed on buses 15,000 ✓ Unique project webpage views 6,000 ✓ Posters printed for distribution on buses and in subway stations 2,419 ✓ Digital screens on buses ran digital messages systemwide at time of posting 2,000 ✓ Average views per social media post 1,300 ✓ Surveys completed between June and August ✓ Comments received via webmail, phone, twitter and mail 1,000 √Survey cards distributed

Redesign Strategies

More Direct Routings

- Streamlined complex, circuitous routings to make them more simple, straight, and direct
- Bus routes with straight and direct routing tend to be more reliable

Bus Stop Balancing

- Every bus stop is a trade-off between convenience of access to the bus and the speed and reliability of service
- NYC buses have the shortest average stop distance (805 ft.) of any major city
- Improved stop spacing in the Bronx to get customers where they are going faster

Improved Connectivity

- Improved east-west bus connections which are crucial for intra-borough travel
- Improved connections to the subway lines
- Improved crosstown access to Manhattan

Increased Frequency

 Improved frequency for 11 routes on 9 key corridors to create an all-day frequent network

More Bus Priority

- NYCDOT has identified 10 key transit priority corridors in the Bronx
- Bus lanes and other priority treatments would provide the biggest benefit to customers
- NYCDOT, with MTA, continues to expand Transit Signal Priority (TSP) in the Bronx



Proposed Final Plan

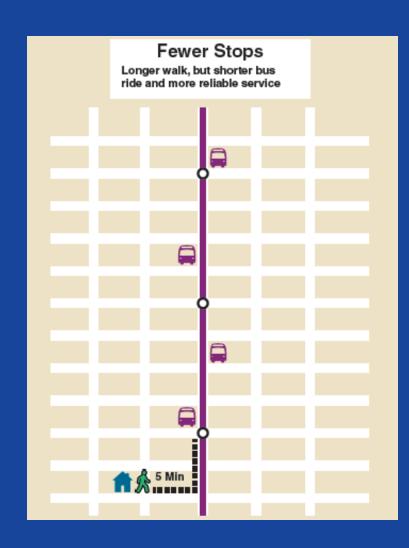
More Direct Routings

- 18 total route changes are proposed with 2 new routes
 - Bx4A
 - Bx6 SBS
 - Bx11
 - Bx15
 - Bx18
 - Bx24
 - Bx25 (new)
 - Bx28
 - Bx29
 - Bx30
 - Bx34
 - Bx35
 - Bx36
 - Bx40
 - Bx42
 - Q50 Ltd
 - M100
 - M125 (new)



Bus Stop Balancing

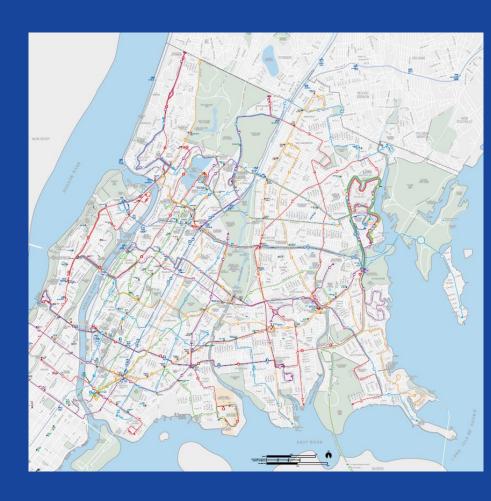
- 400 Local/Limited stops are proposed for removal
- This would improve average stop spacing from every 882 feet to every 1,100 feet
- For every bus stop removed 20 seconds is shaved off a customer's commute
- Those routes with fewer stop removals are due to severe drawbacks (such as elevation) and community impacts if spacing was more aggressive
- Maintained stops that provided connection to subway stations and other bus routes
- Maintained stops with heavy ridership, specifically those used by populations for whom a removal would present a significant burden (e.g. retirement communities, hospitals, schools)





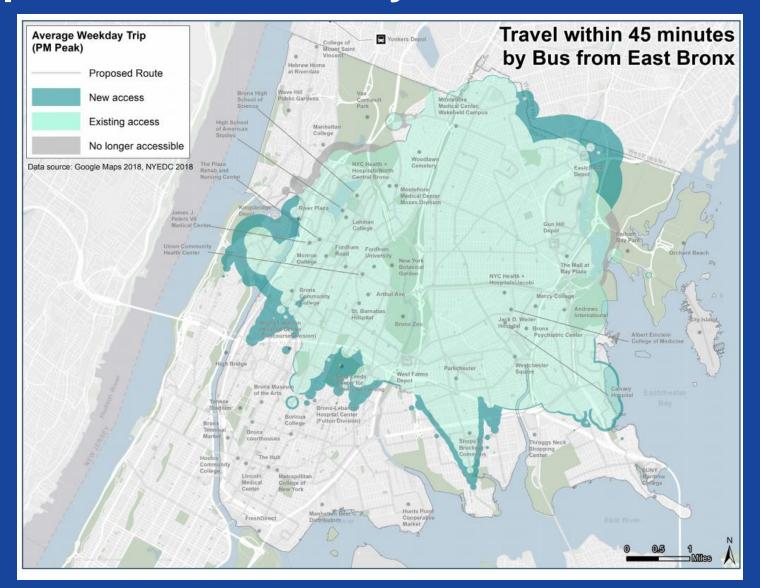
Improved Connectivity

- Ease of connections at key transfer locations
- Route alignment changes bring new access for customers
 - Bx6 SBS extension to Soundview
 - Bx11 extension to Parkchester
 - Bx18 extension in High Bridge
 - Bx25 new service from
 Northern Co-op City to Bedford
 Park
 - Bx30 reroute to Boston Rd
 - Bx34 reroute to terminate at Fordham Plaza
 - Bx35 extension to West Farms
 - Bx40/42 new connection to E
 180 St 25 station

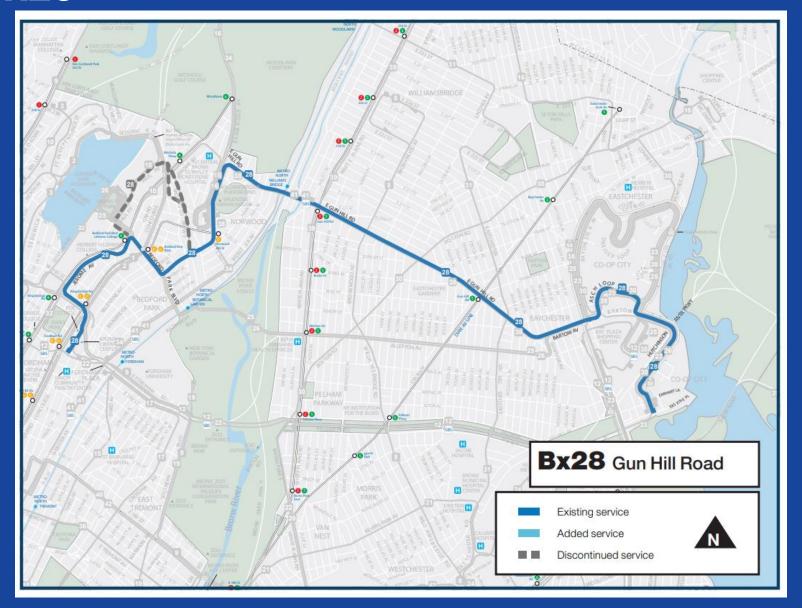




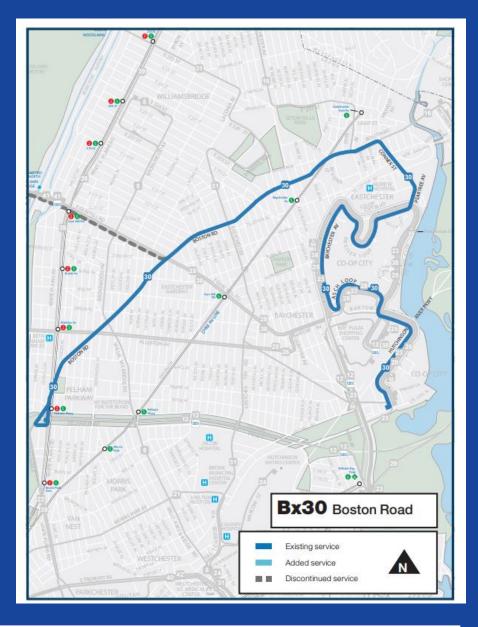
Improved Connectivity



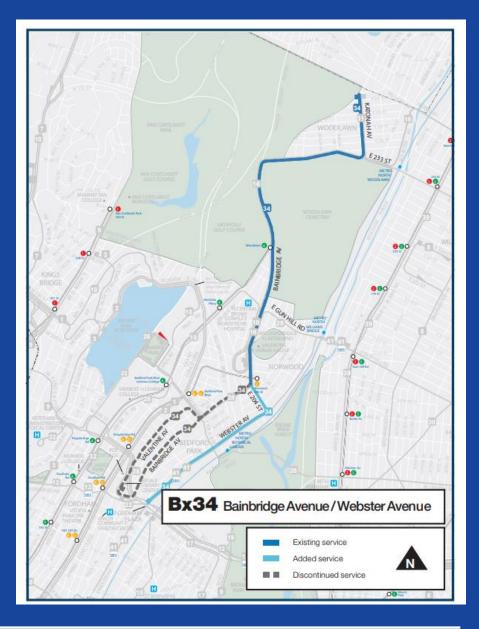
Bx28



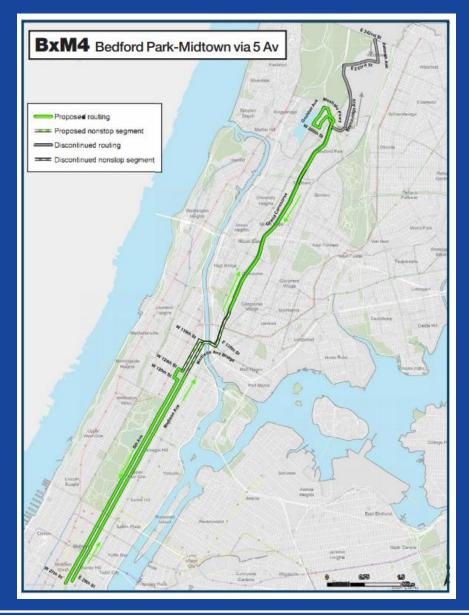
Bx30



Bx34

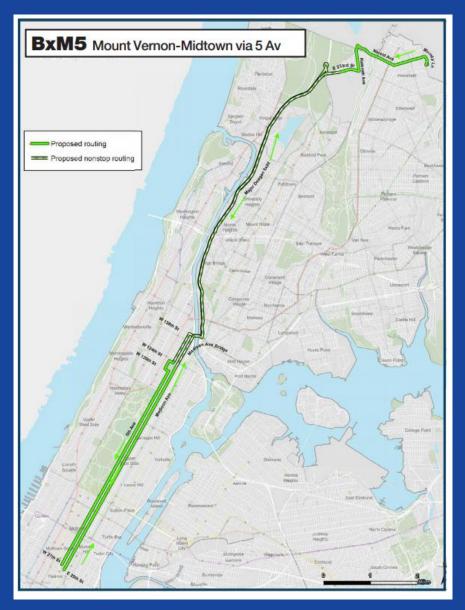


BxM4





BxM5





Increased Frequency

Route	Frequency	Proposed		Proposed F	requency - W	eekday (min.)		Proposed Service Span - Weekday		
	(min.)	(min.)	AM Peak	Midday	PM Peak	Evening	Overnight	SB/WB	NB/EB	
Bx1	15-or-better	15-or-better	-	-	-	12	-	4:15 AM - 5:45 am 6:45 pm - 12:45 am	5:15 am - 6:45 am 8:00 pm - 1:45 am	
Bx1 LTD			8	10	8	-	-	5:45 am - 6:30 pm	6:45 am - 8:00 pm	
Bx2	15-or-better	15-or-better	8	9	8	15	-	5:00 am - 11:30 pm	6:00 am - 1:00 am	
Bx1/2 Combined	8-or-better	8-or-better	4	5	4	7	-			
ВхЗ	8-or-better	8-or-better	6	7	7	8	-	5:15 am - 12:45 am	5:30 am - 1:30 am	
Bx4	30-or-better	15-or-better	10	15	12	15	-	5:00 am - 12:45 am	5:30 am - 1:30 am	
Bx4A	30-or-better	15-or-better	12	15	12	15	-	5:30 am - 12:00 am	5:30 am - 1:00 am	
Bx4/4A Combined	15-or-better	8-or-better	6	8	6	8	-			
Bx5	15-or-better	15-or-better	5	12	8	9	-	5:00 am - 12:45 am	5:15 am - 1:15 am	
Bx6	15-or-better	8-or-better	6	8	6	8	60	24 hours	24 hours	
Bx6 SBS	15-or-better	15-or-better	8	12	10	10	-	5:30 am - 9:15 pm	5:30 am - 9:45 pm	
Bx7	15-or-better	15-or-better	7	11	7	7	-	4:45 am - 1:30 am	4:45 am - 12:45 am	
Bx8	15-or-better	15-or-better	9	13	10	12	-	6:00 am - 10:30 pm	5:30 am - 9:30 pm	
Bx9	8-or-better	8-or-better	5	8	5	8	45	24 hours	24 hours	
Bx10	15-or-better	15-or-better	6	10	8	9	40	24 hours	24 hours	
Bx11	15-or-better	8-or-better	5	8	6	8	40	24 hours	24 hours	
Bx12	15-or-better	15-or-better	10	12	9	13	40	24 hours	24 hours	
Bx12 SBS	8-or-better	8-or-better	4	5	5	6	-	5:15 am - 10:00 pm	5:00 am - 11:00 pm	
Bx13	15-or-better	8-or-better	4	8	4	6	-	5:30 am - 1:00 am	5:00 am - 12:30 am	
Bx15	15-or-better	15-or-better	8	12	9	10	30	24 hours	24 hours	
Bx15 LTD	15-or-better	15-or-better	7	11	8	12	-	5:00 am - 6:45 pm	5:30 am - 7:45 pm	
Bx15 Combined	8-or-better	8 or better	4	6	4	6	30			
Bx16	30-or-better	30-or-better	7	20	10	17	-	5:00 am - 1:15 am	5:30 am - 12:30 am	
Bx17	15-or-better	15-or-better	6	12	9	12	-	4:30 am - 12:45 am	4:15 am - 12:00 am	
Bx18	30 or better	30-or-better	10	20	10	17	-	5:00 am - 1:00 am	5:00 am - 12:45 am	
Bx19	8-or-better	8-or-better	7	8	7	8	45	24 hours	24 hours	
Bx20	Peak Only	Peak Only	17	-	16	-	-	7:30 am - 9:00 am 3:45 pm - 8:00 pm	7:00 am - 8:30 am 3:30 pm - 7:30 pm	
Bx21	15 or better	15-or-better	7	10	8	10	45	24 hours	24 hours	
Bx22	15-or-better	15-or-better	7	12	8	10	60	24 hours	24 hours	
Bx23	30-or-better	30-or-better	6	20	6	15	-	5:30 am - 1:00 am	4:45 am - 11:45 pm	
Bx24	30-or-better	30-or-better	30	30	30	30	60	24 hours	24 hours	
Bx25	-	30-or-better	17	24	18	24	-	5:45 am - 10:45 pm	6:30 am - 11:30 pm	

No change in frequency Increase in frequency Decrease in frequence



Increased Frequency

Route	Frequency	Proposed	Proposed Frequency - Weekday (min.)					Proposed Service Span - Weekday	
	(min.)	(min.)	AM Peak	Midday	PM Peak	Evening	Overnight	SB/WB	NB/EB
Bx26	15-or-better	30-or-better	17	24	18	24	-	5:30 am - 11:00 pm	6:15 am - 11:45 pm
Bx25/26 Combined	-	15-or-better	9	12	9	12	-		
Bx27	15-or-better	15-or-better	5	12	6	9	40	24 hours	24 hours
Bx28	15-or-better	15-or-better	10	15	11	13	40	24 hours	24 Hours
Bx38	15-or-better	15-or-better	10	15	11	13	-	5:45 am - 9:45 pm	6:45 am - 10:00 pm
Bx28/38 Combined	8-or-better	8-or-better	5	8	6	7	40		
Bx29	30-or-better	30-or-better	15	30	15	20	40	24 hours	24 hours
Bx30	15-or-better	15-or-better	8	13	9	12	-	5:15 am - 11:30 pm	6:00 am - 12:00 am
Bx31	15-or-better	15-or-better	8	12	9	12	-	5:15 am - 1:15 am	4:45 am - 12:45 am
Bx32	30-or-better	30-or-better	9	13	11	20	-	6:00 am - 12:00 am	6:15 am - 11:30 pm
Bx33	30-or-better	30-or-better	15	24	16	30	-	5:00 am - 12:30 am	4:30 am - 12:00 am
Bx34	30-or-better	30-or-better	13	20	16	20	-	5:00 am - 1:00 am	5:00 am - 12:30 am
Bx35	15-or-better	15-or-better	6	10	8	10	60	24 hours	24 hours
Bx36	15-or-better	15-or-better	9	9	8	10	50	24 hours	24 hours
Bx36 LTD	15-or-better	15-or-better	10	-	11	-	-	"6:45 am - 9:00 am 3:00 pm - 6:15 pm"	"6:45 am - 10:00 am 2:45 pm - 7:30 pm"
Bx36 Combined	15-or-better	15-or-better	5	9	5	10	50		
Bx39	15-or-better	15-or-better	6	12	10	13	60	24 hours (overnight north of Gun Hill Rd)	24 hours (overnight north of Gun Hill Rd)
Bx40	30-or-better	30-or-better	15	17	15	17	60	24 hours	24 hours
Bx42	30-or-better	30-or-better	15	17	15	15	-	4:30 am - 1:00 am	4:00 am - 12:45 am
Bx40/42 Combined	15-or-better	15-or-better	8	9	8	8	60		
Bx41	15-or-better	15-or-better	12	12	11	11	60	24 hours	24 hours
Bx41 SBS	15-or-better	8-or-better	8	8	8	8	-	5:30 am - 9:00 pm	6:00 am - 9:45 pm
Bx46	30-or-better	30-or-better	30	30	30	30	-	6:00 am - 12:00 am	5:30 am - 11:30 pm
Q50 LTD	30-or-better	30-or-better	15	30	15	24	-	3:30 am - 12:00 am	4:25 am - 1:15 am
M100	15-or-better	15-or-better	8	8	9	12	-	4:15 am - 12:15 am	5:15 am - 1:15 am
M125	-	8-or-better	8	8	8	8	60	24 hours	24 hours

No change in frequency Increase in frequency Decrease in frequency

Express Bus Schedule Changes

- All service reductions are guideline-based
- Numerous routes showed extremely low ridership, especially in the reverse peak direction
- On weekends, most buses carry fewer than 10 passengers per trip across a 14-16 hour service span
- We also reduced span in the reverse-peak direction where ridership was extremely low
- We reinvested much of the savings into insuring our scheduled running time more accurately matches road conditions, hence, improving overall reliability

Route		Proposed	Frequency - W	Veekday (min.)	Proposed Service Span - Weekday		
	AM Peak	Midday	PM Peak	Evening	Overnight	SB/WB	NB/EB
BxM1	8	30	12	30	-	5:30 am - 4:45 pm	6:45 am - 12:45 am
BxM2	15	60	15	30	-	6:00 am - 3:00 pm	12:00 pm - 12:45 am
ВхМЗ	20	60	20	60	-	5:30 am - 1:45 pm	3:00 pm - 12:00 am
BxM4	30	-	30	-	-	5:30 am - 7:30 am	4:30 pm - 6:30 pm
BxM5	30	-	30	-	-	5:30 am - 7:30 am	4:30 pm - 6:30 pm
ВхМ6	20	-	15	60	-	5:30 am - 8:45 am	3:15 pm - 12:15 am
BxM7	10	60	7	10	-	4:45 am - 3:00 pm	12:00 pm - 1:30 am
BxM8	10	60	7	30	-	5:30 am - 12:00 pm	1:00 pm - 12:15 am
BxM9	6	60	8	30	-	4:45 am - 3:00 pm	1:00 pm - 12:15 am
BxM10	10	60	10	30	-	5:30 am - 10:00 pm	7:00 am - 12:15 am
BxM11	10	60	15	20	-	5:30 am - 1:00 pm	1:15 pm - 12:15 am
BxM18	20	-	30	-	-	5:45 am - 7:45 am	4:15 pm - 7:15 pm



Next Steps

Outreach

- We will be out and about in the Bronx and Manhattan to hear from customers & other stakeholders
- Detailed information for public input sessions is on the project website
- https://new.mta.info/bronxbus redesign
 - Community Board presentations
 - Pop-up events and informational sessions
 - In-station open houses

- We also have an alternative Trip Planner available on the project website to allow customers to test out their travel options:
- https://otp-mta-proto.camsysapps.com/

Implementation

- Following outreach, we will begin to finalize the <u>Bronx</u> <u>Bus Network Redesign Plan</u> & prepare for implementation
- You will continue to hear from us as we grow closer to implementation

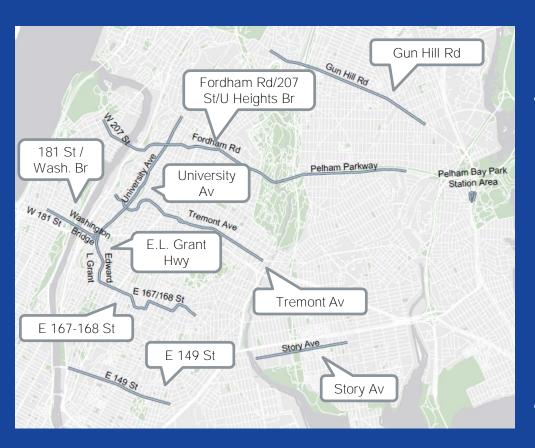
- Key Dates
 - Winter 2020
 - Public Hearing on Plan
 - MTA Board votes on Plan
 - Summer/Fall 2020
 - Implementation

Moving Forward

- The network redesign provides a new baseline upon which the MTA can make adjustments to tailor service based on ridership trends while improving service for the majority of Bronx residents
- We will continue to improve and build upon the Bronx Bus Network Redesign following implementation based on the input we receive from customers, community groups, and stakeholders
- This is an iterative process and we will continue to listen and respond to our customers

NYC DOT Bus Priority Corridors

Identified Bus Priority Corridors



- NYC DOT analyzed 46 major Bronx corridors to identify where bus lanes and other treatments would speed up buses and allow the MTA to operate more frequent service
- The analysis ranked potential buspriority corridors using the following criteria:
 - Demand for bus service
 - Bus performance (speed and reliability)
 - Service levels proposed by MTA
 - Neighborhood demographics
 - Feasibility of implementation
- NYC DOT selected 10 of the highest ranking corridors and has begun studying bus priority projects to accompany the network redesign, with work beginning in 2020

NYCDOT Bus Priority Toolkit







NYC DOT has developed and implemented bus priority treatments to provide faster, more reliable bus service:

- New bus lanes
- Upgraded bus lanes
- Protected bus lanes
- Bus boarders
- Bus queue jump signals
- Curb management
- Pedestrian safety
- Bus stop accessibility
- Turn restrictions

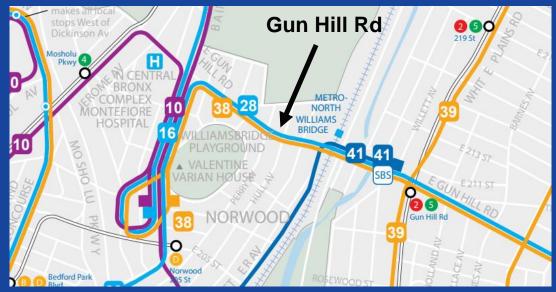
Other bus-supportive technologies: Transit Signal Priority (TSP) and Real-Time Passenger Information (RTPI)

Better Buses Action Plan sets annual goals for bus improvements:

- 10 miles of new bus lane
- 5 miles of upgrades to existing bus lanes
- 300 intersections of new TSP

Gun Hill Rd

Bainbridge Ave to Bartow Ave





- Will carry Bx28, Bx38, and Bx41 Local/SBS routes
 - 44,000 weekday riders
- Major destinations:
 - Montefiore Hospital
 - 2, 5, and D trains; Metro-North
 - Co-Op City
 - Bay Plaza Shopping Center
- Key issues:
 - Average peak hour bus speeds are below 4 mph in CB 7
 - Irregular intersections with long pedestrian crossings
 - Double parking, weaving & merging
 - Buses subject to severe traffice congestion near Bronx River
 Pkwy



University Ave

Kingsbridge Rd to Washington Bridge





- Carries Bx3 bus route
 - 18,000 weekday riders
- Major destinations:
 - James J. Peters VA Medical Center
 - Bronx Community College
 - Fordham Rd Shopping District
 - Riverdale, University Heights, Morris
 Heights, and Washington Heights
- Key issues:
 - Congested corridor with slow bus speeds
 - High bus ridership
 - Conflicts between vehicles and pedestrians and cyclists

Fordham Rd

Cedar Ave to White Plains Rd





- Bx9, Bx12 SBS/Local, Bx17, and Bx22 carry 113,700 weekday riders, of which 53,100 use the Bx12 SBS & Local routes
- Major destinations:
 - Fordham Rd Shopping
 District, Arthur Avenue, and

 Fordham Plaza
 - Bronx Zoo, NY Botanical Garden
 - Fordham University
 - 2, 4, 5, B/D subways; Metro North trains
- Bus speeds have significantly and consistently declined in recent years
- Key issues:
 - Traffic congestion
 - Heavy commercial uses
 - Sidewalk congestion



Potential Treatments

Painted Curbside Bus Lanes:

- Provides bus priority
- Can provide parking/loading during off peak hours



Offset Bus Lanes:

Provides bus priority while maintaining curb access



Potential Treatments

Bus Queue Jump Signals:

- Prioritizes buses at intersections
- Allows buses to get in front of traffic queues

Bus Boarders:

- Reduces sidewalk congestion
- Improves bus operations at bus stops







Next Steps

Fall 2019

- Presentation to CB 7
- Ongoing coordination with MTA
- Ongoing outreach with businesses
- Additional data analysis

Winter 2019/2020

- Develop draft street design plans
- Present draft plans to CB 7

Spring 2020

- Develop final street design plans
- Present final plans to CB 7

Later in 2020

Implement project improvements

Thank you

FastForward.mta.info
New.mta.info/BronxBusRedesign
#fastforwardNYC

