

Post-Draft Plan Update

Outreach Summary

200	✓Subway stations with digital screens ran digital messages systemwide at time of posting
50	✓ Social media posts promoting the Bronx Bus Network Redesign
13	✓On-street engagement events in the Bronx and Upper Manhattan in July and August
11	✓ Community Board presentations in the Bronx and Manhattan
9	✓Open Houses in the Bronx (8) and Upper Manhattan (1)
6	✓Workshops to introduce the project
3	✓Videos of our presentations to the Joint Borough Service Cabinet/Borough Board available on Bronxnet.org
2	✓ Fast Forward Community Conversations
1	✓Update to the public timeline with explanation to support transparency
✓	✓Met with all stakeholders who requested a meeting or phone call

Outreach Summary

16,000 ✓ Pamphlets handed out by our street team or distributed on buses 15,000 ✓ Unique project webpage views 6,000 ✓ Posters printed for distribution on buses and in subway stations 2,419 ✓ Digital screens on buses ran digital messages systemwide at time of posting 2,000 ✓ Average views per social media post 1,300 ✓ Surveys completed between June and August ✓ Comments received via webmail, phone, twitter and mail 1,000 √Survey cards distributed

Redesign Strategies

More Direct Routings

- Streamlined complex, circuitous routings to make them more simple, straight, and direct
- Bus routes with straight and direct routing tend to be more reliable

Bus Stop Balancing

- Every bus stop is a trade-off between convenience of access to the bus and the speed and reliability of service
- NYC buses have the shortest average stop distance (805 ft.) of any major city
- Improved stop spacing in the Bronx to get customers where they are going faster

Improved Connectivity

- Improved east-west bus connections which are crucial for intra-borough travel
- Improved connections to the subway lines
- Improved crosstown access to Manhattan

Increased Frequency

 Improved frequency for 11 routes on 9 key corridors to create an all-day frequent network

More Bus Priority

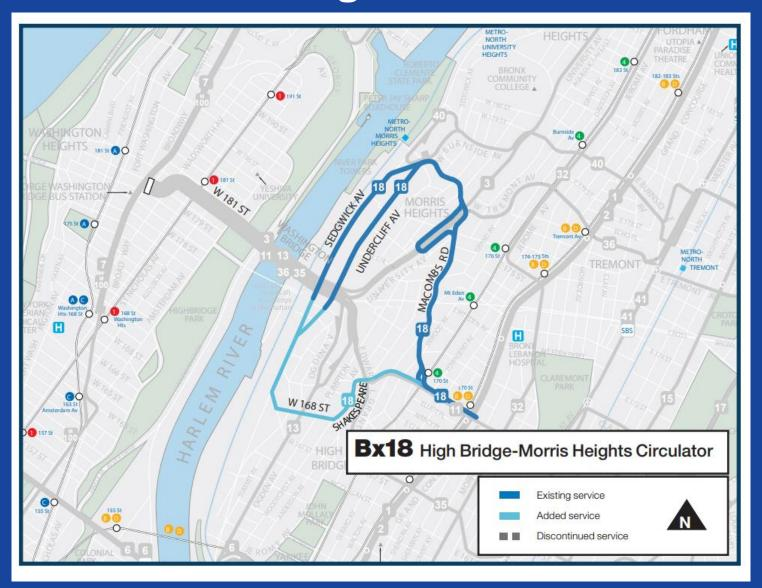
- NYCDOT has identified 10 key transit priority corridors in the Bronx
- Bus lanes and other priority treatments would provide the biggest benefit to customers
- NYCDOT, with MTA, continues to expand Transit Signal Priority (TSP) in the Bronx

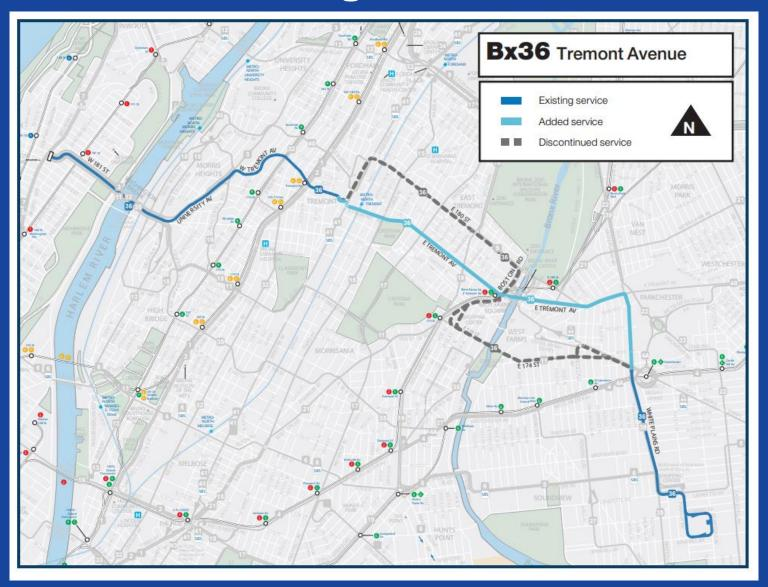


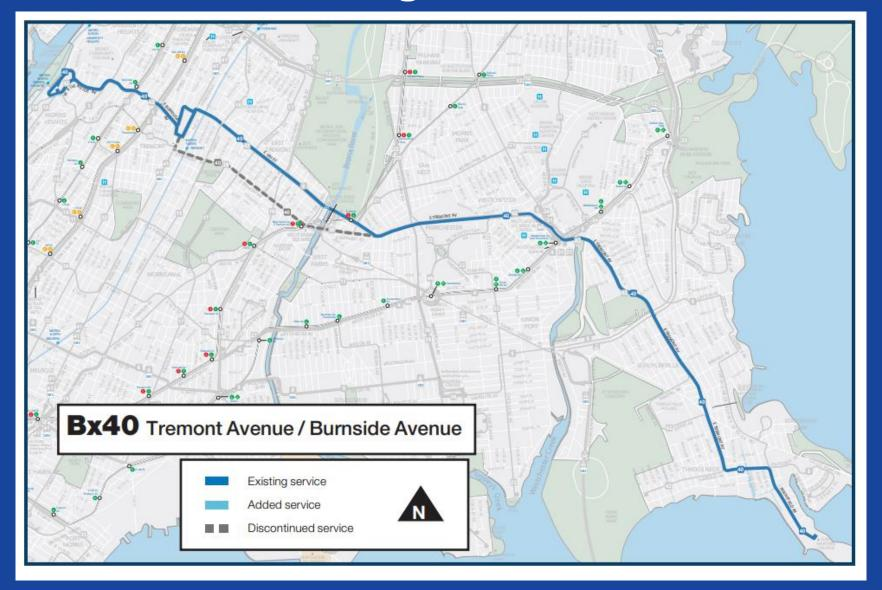
Proposed Final Plan

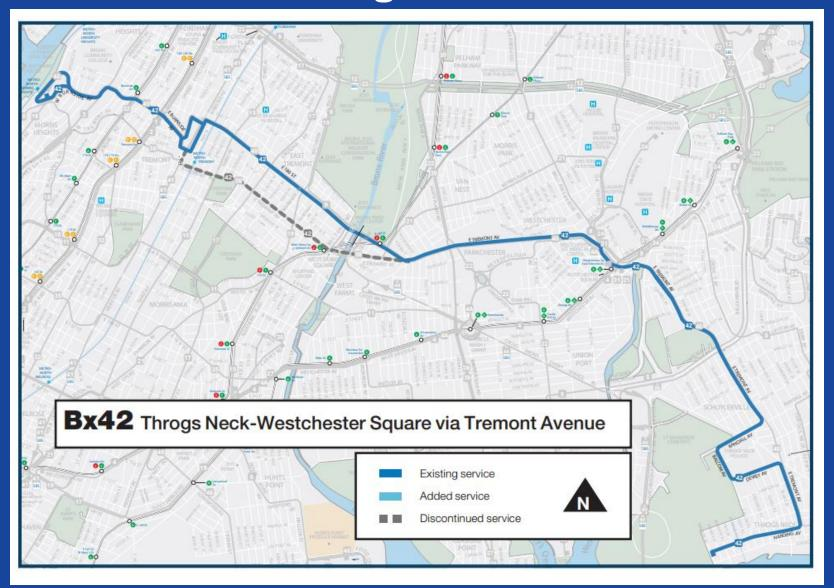
- 18 total route changes are proposed with 2 new routes
 - Bx4A
 - Bx6 SBS
 - Bx11
 - Bx15
 - Bx18
 - Bx24
 - Bx25 (new)
 - Bx28
 - Bx29
 - Bx30
 - Bx34
 - Bx35
 - Bx36
 - Bx40
 - Bx42
 - Q50 Ltd
 - M100
 - M125 (new)





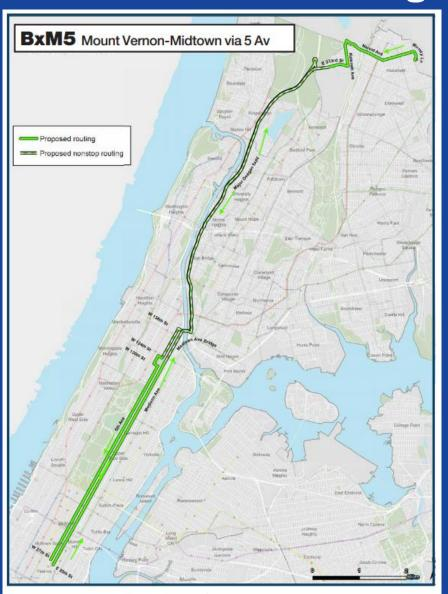








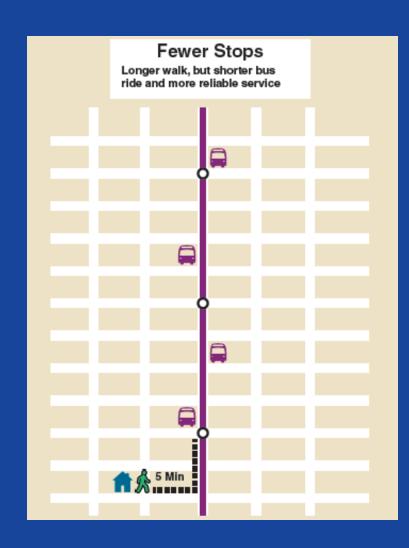






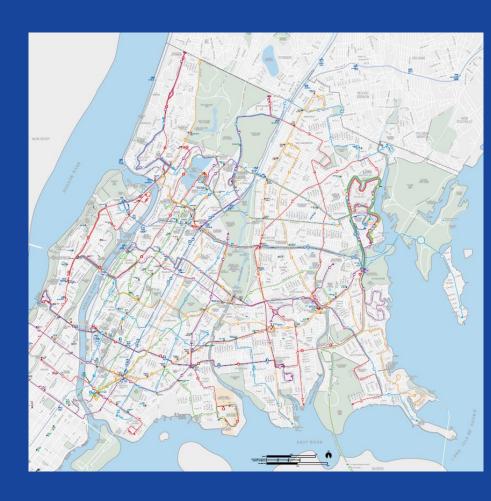
Bus Stop Balancing

- 400 Local/Limited stops are proposed for removal
- This would improve average stop spacing from every 882 feet to every 1,100 feet
- For every bus stop removed 20 seconds is shaved off a customer's commute
- Those routes with fewer stop removals are due to severe drawbacks (such as elevation) and community impacts if spacing was more aggressive
- Maintained stops that provided connection to subway stations and other bus routes
- Maintained stops with heavy ridership, specifically those used by populations for whom a removal would present a significant burden (e.g. retirement communities, hospitals, schools)



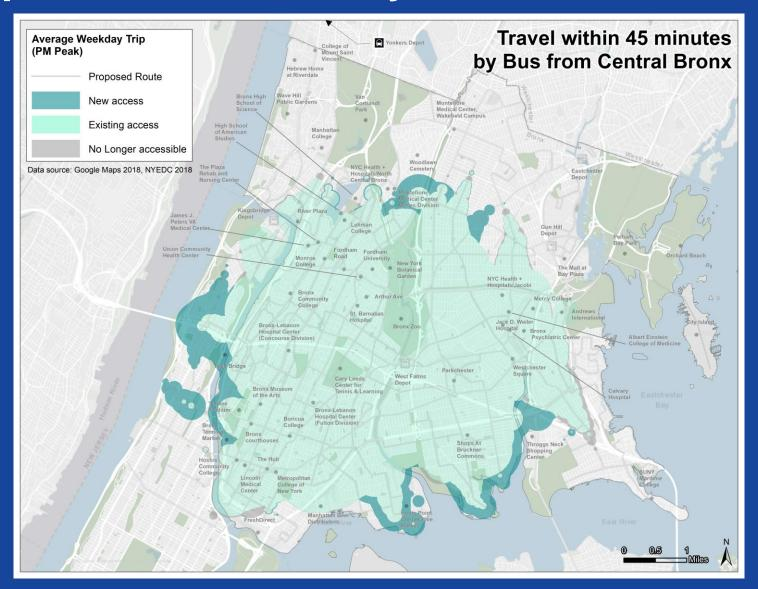
Improved Connectivity

- Ease of connections at key transfer locations
- Route alignment changes bring new access for customers
 - Bx6 SBS extension to Soundview
 - Bx11 extension to Parkchester
 - Bx18 extension in High Bridge
 - Bx25 new service from
 Northern Co-op City to Bedford
 Park
 - Bx30 reroute to Boston Rd
 - Bx34 reroute to terminate at Fordham Plaza
 - Bx35 extension to West Farms
 - Bx40/42 new connection to E
 180 St 25 station

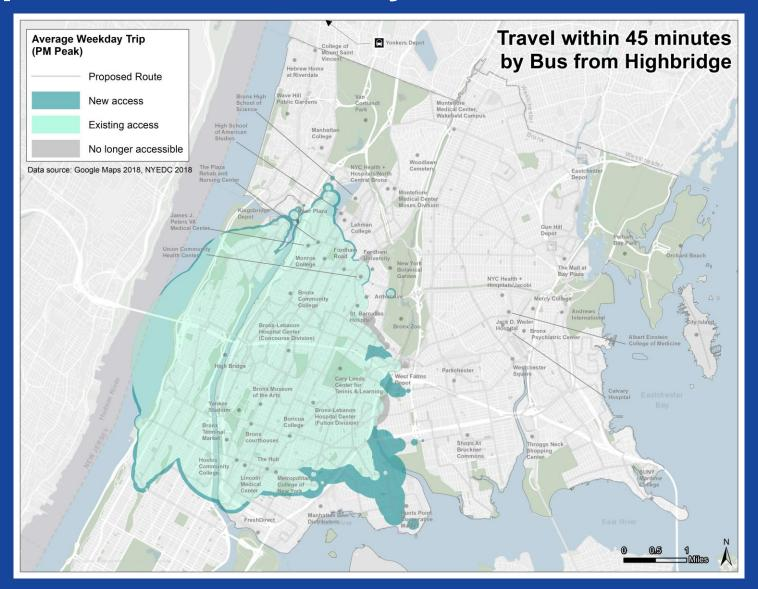




Improved Connectivity



Improved Connectivity



Increased Frequency

Route	Frequency	Proposed	Proposed Frequency - Weekday (min.)				Proposed Service Span - Weekday		
	(min.)	(min.)	AM Peak	Midday	PM Peak	Evening	Overnight	SB/WB	NB/EB
Bx1	15-or-better	15-or-better	-	-	-	12	-	4:15 AM - 5:45 am 6:45 pm - 12:45 am	5:15 am - 6:45 am 8:00 pm - 1:45 am
Bx1 LTD			8	10	8	-	-	5:45 am - 6:30 pm	6:45 am - 8:00 pm
Bx2	15-or-better	15-or-better	8	9	8	15	-	5:00 am - 11:30 pm	6:00 am - 1:00 am
Bx1/2 Combined	8-or-better	8-or-better	4	5	4	7	-		
ВхЗ	8-or-better	8-or-better	6	7	7	8	-	5:15 am - 12:45 am	5:30 am - 1:30 am
Bx4	30-or-better	15-or-better	10	15	12	15	-	5:00 am - 12:45 am	5:30 am - 1:30 am
Bx4A	30-or-better	15-or-better	12	15	12	15	-	5:30 am - 12:00 am	5:30 am - 1:00 am
Bx4/4A Combined	15-or-better	8-or-better	6	8	6	8	-		
Bx5	15-or-better	15-or-better	5	12	8	9	-	5:00 am - 12:45 am	5:15 am - 1:15 am
Bx6	15-or-better	8-or-better	6	8	6	8	60	24 hours	24 hours
Bx6 SBS	15-or-better	15-or-better	8	12	10	10	-	5:30 am - 9:15 pm	5:30 am - 9:45 pm
Bx7	15-or-better	15-or-better	7	11	7	7	-	4:45 am - 1:30 am	4:45 am - 12:45 am
Bx8	15-or-better	15-or-better	9	13	10	12	-	6:00 am - 10:30 pm	5:30 am - 9:30 pm
Bx9	8-or-better	8-or-better	5	8	5	8	45	24 hours	24 hours
Bx10	15-or-better	15-or-better	6	10	8	9	40	24 hours	24 hours
Bx11	15-or-better	8-or-better	5	8	6	8	40	24 hours	24 hours
Bx12	15-or-better	15-or-better	10	12	9	13	40	24 hours	24 hours
Bx12 SBS	8-or-better	8-or-better	4	5	5	6	-	5:15 am - 10:00 pm	5:00 am - 11:00 pm
Bx13	15-or-better	8-or-better	4	8	4	6	-	5:30 am - 1:00 am	5:00 am - 12:30 am
Bx15	15-or-better	15-or-better	8	12	9	10	30	24 hours	24 hours
Bx15 LTD	15-or-better	15-or-better	7	11	8	12	-	5:00 am - 6:45 pm	5:30 am - 7:45 pm
Bx15 Combined	8-or-better	8 or better	4	6	4	6	30		
Bx16	30-or-better	30-or-better	7	20	10	17	-	5:00 am - 1:15 am	5:30 am - 12:30 am
Bx17	15-or-better	15-or-better	6	12	9	12	-	4:30 am - 12:45 am	4:15 am - 12:00 am
Bx18	30 or better	30-or-better	10	20	10	17	-	5:00 am - 1:00 am	5:00 am - 12:45 am
Bx19	8-or-better	8-or-better	7	8	7	8	45	24 hours	24 hours
Bx20	Peak Only	Peak Only	17	-	16	-	-	7:30 am - 9:00 am 3:45 pm - 8:00 pm	7:00 am - 8:30 am 3:30 pm - 7:30 pm
Bx21	15 or better	15-or-better	7	10	8	10	45	24 hours	24 hours
Bx22	15-or-better	15-or-better	7	12	8	10	60	24 hours	24 hours
Bx23	30-or-better	30-or-better	6	20	6	15	-	5:30 am - 1:00 am	4:45 am - 11:45 pm
Bx24	30-or-better	30-or-better	30	30	30	30	60	24 hours	24 hours
Bx25	-	30-or-better	17	24	18	24	-	5:45 am - 10:45 pm	6:30 am - 11:30 pm

No change in frequency Increase in frequency Decrease in frequency



Increased Frequency

Route	Frequency	Proposed	Proposed Frequency - Weekday (min.)					Proposed Service Span - Weekday	
	(min.)	(min.)	AM Peak	Midday	PM Peak	Evening	Overnight	SB/WB	NB/EB
Bx26	15-or-better	30-or-better	17	24	18	24	-	5:30 am - 11:00 pm	6:15 am - 11:45 pm
Bx25/26 Combined	-	15-or-better	9	12	9	12	-		
Bx27	15-or-better	15-or-better	5	12	6	9	40	24 hours	24 hours
Bx28	15-or-better	15-or-better	10	15	11	13	40	24 hours	24 Hours
Bx38	15-or-better	15-or-better	10	15	11	13	-	5:45 am - 9:45 pm	6:45 am - 10:00 pm
Bx28/38 Combined	8-or-better	8-or-better	5	8	6	7	40		
Bx29	30-or-better	30-or-better	15	30	15	20	40	24 hours	24 hours
Bx30	15-or-better	15-or-better	8	13	9	12	-	5:15 am - 11:30 pm	6:00 am - 12:00 am
Bx31	15-or-better	15-or-better	8	12	9	12	-	5:15 am - 1:15 am	4:45 am - 12:45 am
Bx32	30-or-better	30-or-better	9	13	11	20	-	6:00 am - 12:00 am	6:15 am - 11:30 pm
Bx33	30-or-better	30-or-better	15	24	16	30	-	5:00 am - 12:30 am	4:30 am - 12:00 am
Bx34	30-or-better	30-or-better	13	20	16	20	-	5:00 am - 1:00 am	5:00 am - 12:30 am
Bx35	15-or-better	15-or-better	6	10	8	10	60	24 hours	24 hours
Bx36	15-or-better	15-or-better	9	9	8	10	50	24 hours	24 hours
Bx36 LTD	15-or-better	15-or-better	10	-	11	-	-	"6:45 am - 9:00 am 3:00 pm - 6:15 pm"	"6:45 am - 10:00 am 2:45 pm - 7:30 pm"
Bx36 Combined	15-or-better	15-or-better	5	9	5	10	50		
Bx39	15-or-better	15-or-better	6	12	10	13	60	24 hours (overnight north of Gun Hill Rd)	24 hours (overnight north of Gun Hill Rd)
Bx40	30-or-better	30-or-better	15	17	15	17	60	24 hours	24 hours
Bx42	30-or-better	30-or-better	15	17	15	15	-	4:30 am - 1:00 am	4:00 am - 12:45 am
Bx40/42 Combined	15-or-better	15-or-better	8	9	8	8	60		
Bx41	15-or-better	15-or-better	12	12	11	11	60	24 hours	24 hours
Bx41 SBS	15-or-better	8-or-better	8	8	8	8	-	5:30 am - 9:00 pm	6:00 am - 9:45 pm
Bx46	30-or-better	30-or-better	30	30	30	30	-	6:00 am - 12:00 am	5:30 am - 11:30 pm
Q50 LTD	30-or-better	30-or-better	15	30	15	24	-	3:30 am - 12:00 am	4:25 am - 1:15 am
M100	15-or-better	15-or-better	8	8	9	12	-	4:15 am - 12:15 am	5:15 am - 1:15 am
M125	-	8-or-better	8	8	8	8	60	24 hours	24 hours

No change in frequency Increase in frequency Decrease in frequency

Express Bus Schedule Changes

- All service reductions are guideline-based
- Numerous routes showed extremely low ridership, especially in the reverse peak direction
- On weekends, most buses carry fewer than 10 passengers per trip across a 14-16 hour service span
- We also reduced span in the reverse-peak direction where ridership was extremely low
- We reinvested much of the savings into insuring our scheduled running time more accurately matches road conditions, hence, improving overall reliability

Route		Proposed	Frequency - W	eekday (min.)	Proposed Service Span - Weekday		
	AM Peak	Midday	PM Peak	Evening	Overnight	SB/WB	NB/EB
BxM1	8	30	12	30	-	5:30 am - 4:45 pm	6:45 am - 12:45 am
BxM2	15	60	15	30	-	6:00 am - 3:00 pm	12:00 pm - 12:45 am
ВхМЗ	20	60	20	60	-	5:30 am - 1:45 pm	3:00 pm - 12:00 am
BxM4	30	-	30	-	-	5:30 am - 7:30 am	4:30 pm - 6:30 pm
BxM5	30	-	30	-	-	5:30 am - 7:30 am	4:30 pm - 6:30 pm
BxM6	20	-	15	60	-	5:30 am - 8:45 am	3:15 pm - 12:15 am
ВхМ7	10	60	7	10	-	4:45 am - 3:00 pm	12:00 pm - 1:30 am
BxM8	10	60	7	30	-	5:30 am - 12:00 pm	1:00 pm - 12:15 am
ВхМ9	6	60	8	30	-	4:45 am - 3:00 pm	1:00 pm - 12:15 am
BxM10	10	60	10	30	-	5:30 am - 10:00 pm	7:00 am - 12:15 am
BxM11	10	60	15	20	-	5:30 am - 1:00 pm	1:15 pm - 12:15 am
BxM18	20	-	30	-	-	5:45 am - 7:45 am	4:15 pm - 7:15 pm



Next Steps

Outreach

- We will be out and about in the Bronx and Manhattan to hear from customers & other stakeholders
- Detailed information for public input sessions will be on the project website closer to publication:
 - Community Board presentations
 - Pop-up events and informational sessions
 - Open houses

 We also have an alternative Trip Planner available on the project website to allow customers to test out their travel options

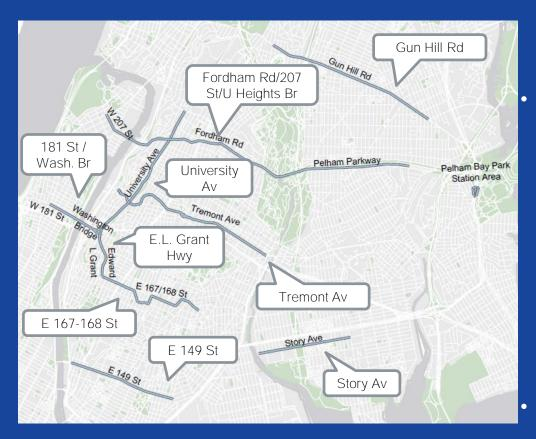
Implementation

- Following outreach, we will begin to finalize the <u>Bronx</u>
 <u>Bus Network Redesign Plan</u>
 & prepare for implementation
- You will continue to hear from us as we grow closer to implementation

- Key Dates
 - Winter 2020
 - Public Hearing on Plan
 - MTA Board votes on Plan
 - Summer/Fall 2020
 - Implementation

NYC DOT Bus Priority Corridors

Identified Bus Priority Corridors



- NYC DOT analyzed 46 major Bronx corridors to identify where bus lanes and other treatments would speed up buses and allow the MTA to operate more frequent service
- The analysis ranked potential buspriority corridors using the following criteria:
 - Demand for bus service
 - Bus performance (speed and reliability)
 - Service levels proposed by MTA
 - Neighborhood demographics
 - Feasibility of implementation
 - NYC DOT selected 10 of the highest ranking corridors and has begun studying bus priority projects to accompany the network redesign, with work beginning in 2020

NYCDOT Bus Priority Toolkit







NYC DOT has developed and implemented bus priority treatments to provide faster, more reliable bus service:

- New bus lanes
- Upgraded bus lanes
- Protected bus lanes
- Transit and freight priority streets
- Bus boarders
- Bus queue jump signals
- Curb management
- Pedestrian safety
- Bus stop accessibility
- Turn restrictions

Other bus-supportive technologies: Transit Signal Priority (TSP) and Real-Time Passenger Information (RTPI)

Better Buses Action Plan sets annual goals for bus improvements:

- 10 miles of new bus lane
- 5 miles of upgrades to existing bus lanes
- 300 intersections of new TSP



Tremont Avenue

Sedgwick Ave to Boston Rd



- Bx36 bus route carries 36,800 weekday riders
- Major destinations:
 - Tremont Avenue Shopping
 - Tremont Park
 - Connections 11 Bus Routes and the B/D, 2/5 Subway
 Lines and Metro-North
 Trains
- Average bus speeds: 4.3 mph during PM peak
- Key issues:
 - Congested corridor w/ slow bus speeds
 - Buses caught in traffic
 - Double parking
 - Vehicles blocking bus stops





University Ave

Kingsbridge Rd to Washington Bridge



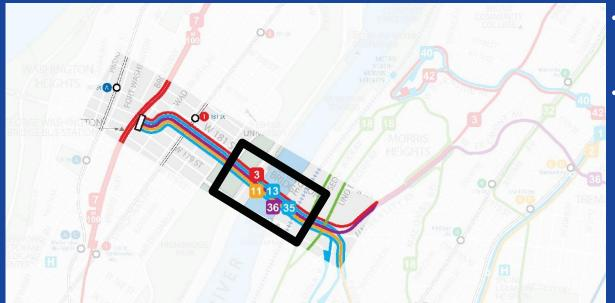
- Bx3 & Bx36 carry 55,000 weekday riders, with 12,700 riders on University Ave alone
- Average bus speeds:
 - 5.2 mph (PM)

Key issues:

- Congested corridor w/ slow bus speeds
- High bus ridership
- Conflicts between vehicles and pedestrians and cyclists

Washington Bridge

Amsterdam Ave to University Ave





- Bx3, Bx11, Bx13, Bx35, Bx36 carry 111,400 weekday riders, of which 36,800 cross Washington Bridge
- Major destinations:
 - A and 1 trains in Manhattan
 - Washington Heights shopping hub
 - George Washington Bridge Bus Terminal
 - Educational facilities
 - New York Presbyterian Hospital
- Average bus speeds: 5 mph during PM peak
- Key issues:
 - Traffic congestion
 - Primary link between
 Washington Heights and the Bronx



Fordham Rd

Cedar Ave to White Plains Rd





- Bx9, Bx12 SBS/Local, Bx17, and Bx22 carry 113,700 weekday riders, of which 53,100 use the Bx12 SBS & Local
- Major destinations:
 - Fordham Rd Shopping
 District, Arthur Avenue, and

 Fordham Plaza
 - Bronx Zoo, NY Botanical Garden
 - Fordham University
 - 2, 4, 5, B/D subways; Metro North train
- Bus speeds have significantly and consistently declined in recent years
- Key issues:
 - Traffic congestion
 - Heavy commercial
 - Pedestrian congestion



Bus Priority Corridors: Next Steps

Fall 2019

- Present potential treatments to CBs
- Collect traffic data
- Survey businesses on loading needs/patterns

Winter/Spring 2020

- Analyze traffic data
- Develop draft street design plan
- Present draft plan to CBs and local stakeholders

Later in 2020

- Develop detailed final plan
- Present detailed final plan to CBs and local stakeholders
- Implement project improvements

Thank you

FastForward.mta.info
New.mta.info/BronxBusRedesign
#fastforwardNYC

